

Release guide

LuciadCPillar 2023.0



Contents

About this release	3
Benefits of new features	4
Elevation data beyond the pretty picture	4
Updated software requirements	5
Requirements for C++ development on Linux	5
Requirements for Android development	5
Other improvements	6
About Hexagon	7



About this release

The 2023.0 release of LuciadCPillar structurally extends the support for elevation data with DTED/DMED and GeoTIFF and adds a new API to retrieve the height at a specific location. In addition, the release includes several updates and improvements.

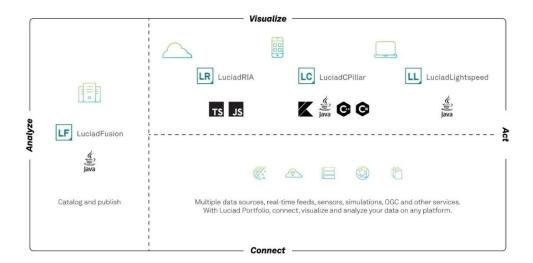


Figure 1: The Luciad portfolio

6 June 2023



Benefits of new features

Elevation data beyond the pretty picture

LuciadCPillar has always offered a terrain visualization feature, as illustrated in Figure 2. From the outset, you can load GeoPackage data with elevation information, and LuciadCPillar displays the terrain as a 3D mesh and drapes imagery over the terrain for a realistic rendition of the landscape.

In this release, we structurally extend the support for elevation data. First, LuciadCPillar now supports the DTED/DMED and GeoTIFF data formats. GeoTIFF data containing imagery was already supported. With this release, single-band GeoTIFF data using either 32-bit float or 16-bit integer data is considered elevation data.

Now you can also load multiple elevation datasets, each with distinct geographical coverage. In addition, you can now use the API to request elevation values for locations, such as the elevation data below the mouse cursor. This is illustrated in Figure 3.

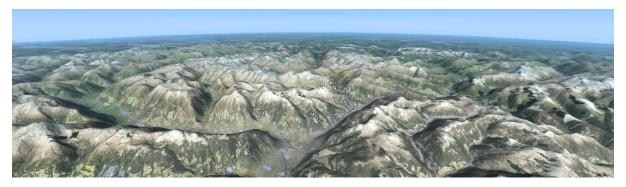


Figure 2: 3D terrain visualized in LuciadCPillar

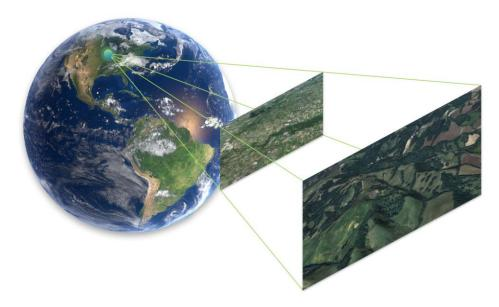


Figure 3: LuciadCPillar supports multiple elevation datasets, with different geographic coverage.



Documentation

The article "How to load elevation data" has been updated. It combines all information related to the topic. For more details, refer to the new articles "Decode and visualize DTED and DMED elevation data" and "How to get height data from a raster model."

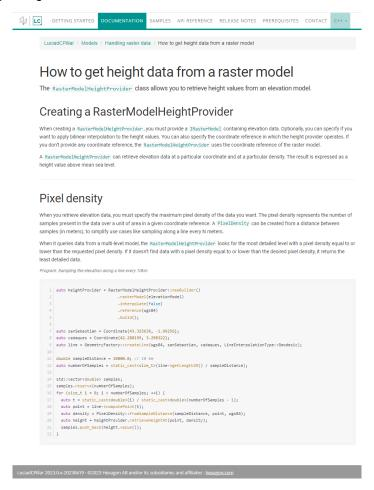


Figure 4: A new article has been added to guide you while retrieving height data in your application.

Updated software requirements

Requirements for C++ development on Linux

LuciadCPillar no longer supports Linux distributions using the old ABI. This means that you cannot develop and deploy LuciadCPillar 2023.0 on RHEL 7 or CentOS 7.

Requirements for Android development

For LuciadCPillar 2023.0, we raised the supported API version from API Level 28 (Android 9) to API Level 29 (Android 10).

Documentation and contact information

All software and system requirements are collected and kept up to date in the article "Hardware and software requirements" (see Figure 5).



To keep up with the fast pace at which the Android platform evolves, the Android API level supported by LuciadCPillar will increase with the Android versions that Google actively supports. Because Google releases a new version of the Android operating system approximately every year (cfr. https://en.wikipedia.org/wiki/Android_version_history), the oldest API level supported by LuciadCPillar will change with each major LuciadCPillar release. The table below illustrates this planned evolution.

LuciadCPillar version	2023.0	2023.1	2024.0	2024.1	2025.0	
Supported API version	API Level 29 (Android 10)	API Level 29 (Android 10)	API level 30 (Android 11)	API Level 30 (Android 11)	API Level 31 (Android 12)	

Figure 5: The policy for supported Android versions is included in the documentation, as part of the article "Hardware and software requirements."

If you have questions or feedback, please contact the Luciad product management team at product.management.luciad.gsp@hexagon.com.

Other improvements

- You can now request military unit symbols as icons. This comes in handy when you want to use
 the military icons in UI components, in addition to visualizing your tactical plans on the map. An
 example of such a UI component could be a mission-specific order of battle (ORBAT) view.
- You can now add authentication headers and query parameters to HSPC, OGC 3D tiles, WMS and WMTS requests. You can also change these headers and parameters. Additional information is available in the article "How to customize HTTP requests to load access-restricted data" (see Figure 6).
- The WMTS client now supports data organized in an irregular tile structure. This improvement relates to the WMTS tile matrix set concept. For instance, a set of tile matrices can define distinct tile matrices and can be optimized for specific scales with distinct top left corners.

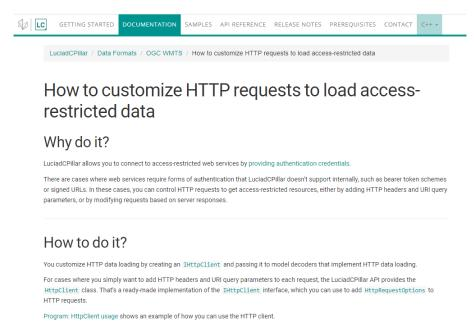


Figure 6: This release offers additional documentation on adding authentication headers to HSPC, OGC 3D tiles, WMS and WMTS requests.

6 June 2023



About Hexagon

Hexagon is a global leader in digital reality solutions, combining sensor, software and autonomous technologies. We are putting data to work to boost efficiency, productivity, quality and safety across industrial, manufacturing, infrastructure, public sector and mobility applications.

Our technologies are shaping production and people-related ecosystems to become increasingly connected and autonomous — ensuring a scalable, sustainable future.

Hexagon's Safety, Infrastructure & Geospatial division improves the resilience and sustainability of the world's critical services and infrastructure. Our solutions turn complex data about people, places and assets into meaningful information and capabilities for better, faster decision-making in public safety, utilities, defense, transportation and government.

Hexagon (Nasdaq Stockholm: HEXA B) has approximately 23,000 employees in 50 countries and net sales of approximately 4.3bn EUR. Learn more at hexagon.com and follow us @HexagonAB.

Copyright

© 2023 Hexagon AB and/or its subsidiaries and affiliates. All rights reserved

Warning: The product made the subject of this documentation, including the computer program, icons, graphical symbols, file formats, audio-visual displays and documentation (including this documentation) (collectively, the "Subject Product") may be used only as permitted under the applicable software license agreement, and subject to all limitations and terms applicable to use of the Subject Product therein. The Subject Product contains confidential and proprietary information of Intergraph Corporation, a member of the Hexagon Group of companies ("Hexagon"), its affiliates, and/or third parties. As such, the Subject Product is protected by patent, trademark, copyright and/or trade secret law and may not be transferred, assigned, provided, or otherwise made available to any third party in violation of applicable terms and conditions cited further below.

Terms of use

By installing, copying, downloading, accessing, viewing or otherwise using the Subject Product, you agree to be bound by the terms of the EULA found here: https://legaldocs.hexagon.com/sig/Licenses/EULA_SA_SIG-Eng_062021.pdf

Disclaimers

Hexagon and its suppliers believe the information in this publication is accurate as of its publication date. Hexagon is not responsible for any error that may appear in this document. The information and the software discussed in this document are subject to change without notice.

Language translation disclaimer: The official version of the documentation is in English. Any translation of this document into a language other than English is not an official version and has been provided for convenience only. Some portions of a translation may have been created using machine translation. Any translation is provided "as is." Any discrepancies or differences occurring in a translation versus the official English version are not binding and have no legal effect for compliance or enforcement purposes. Hexagon disclaims any and all warranties, whether express or implied, as to the accuracy of any translation.

Reasonable efforts have been made to provide an accurate translation; however, no translation, whether automated or provided by human translators is perfect. If any questions arise related to the accuracy of the information contained in a translated version of Documentation, please refer to its official English version. Additionally, some text, graphics, PDF documents and other accompanying material may not have been translated.



Links to third-party websites

This document may provide links to third-party websites for your convenience and information. Third-party websites will be governed by their own terms and conditions. Hexagon does not endorse companies or products to which it links.

Third-party websites are owned and operated by independent parties over which Hexagon has no control. Hexagon shall not have any liability resulting from your use of the third-party website. Any link you make to or from the third-party website will be at your own risk and any information you share with the third-party website will be subject to the terms of the third-party website, including those relating to confidentiality, data privacy and security.

Hexagon provides access to Hexagon international data and, therefore, may contain references or cross references to Hexagon products, programs and services that are not announced in your country. These references do not imply that Hexagon intends to announce such products, programs or services in your country.

Revisions

Hexagon reserves the right to revise these terms at any time. You are responsible for regularly reviewing these Terms. Your continued use of this document after the effective date of such changes constitutes your acceptance of and agreement to such changes.

Questions

Contact us with any questions regarding these terms.