

# RELEASE GUIDE IMAGESTATION 2018

Version 16.5 February 27, 2018



# Contents

About This Release	4
ImageStation	4
New Platforms	4
GeoMedia 2018 and Core Components	4
Licensing	4
New Technology	5
Expanded Support for Satellite Sensors in ISPM/ISAT	5
Automatic Pass/Tie Point Generation for RPC Projects	7
Import UAV Data	8
Import IMAGINE Photogrammetry Projects	8
Ability to Map ADS Data to GDA94 and GDA2020 Datums	9
Calculate Volume	10
ISDQ Spatial Models	11
Support for GeoTIFF Elevation Files	11
Support for Version 1.4 LAS/LAZ Files	11
Label Change for Cursor Sensitivity Settings	12
New Product Installer	12
Support for NVIDIA Quadro P series Graphic Cards (ISPM, ISAT, ISSG, ISSD)	12
System Requirements	13
ImageStation	13
Currently Qualified Graphics Boards for Stereo Viewing <sup>2,3</sup>	16
System Requirements Notes	17
Issues Resolved	18
ImageStation Orientations (ISPM, ISAT, ISST)	18
ImageStation Stereo Display (ISSD)	19
ImageStation Stereo for GeoMedia (ISSG)	19
ImageStation DTM for GeoMedia (ISDG)	20
ImageStation Image Formatter (ISIF)	20



	ImageStation Automatic Elevations Extended (ISAE-X)	.21
	ImageStation OrthoPro (ISOP)	. 21
Depre	ecated	. 22
	Windows 8	. 22
	SQL Server 2012	. 22
	ISPM Commands	. 22
Know	n Issues	. 22
	Jerky Roam Performance in ISSG on Windows 7	. 22
About	t Us	. 22
Convr	right	. 23



# **ABOUT THIS RELEASE**

This document describes the enhancements for ImageStation. Although the information in this document is current as of the product release, see the Hexagon Geospatial Support website for the most current version.

This release includes both enhancements and fixes. For information on fixes that were made to ImageStation for this release, see the Issues Resolved section. For information on enhancements, see the New Technology section.

This document is only an overview and does not provide all the details about the product's capabilities. See the online help and other documents provided with ImageStation for more information.

# **IMAGESTATION**

ImageStation® software suite enables digital photogrammetry production workflows, including project creation, orientation, and triangulation from aerial and satellite imagery. It also provides stereo GIS feature collection and editing, digital terrain model (DTM) collection and editing, as well as orthophoto production and editing. ImageStation is specially designed for high-volume photogrammetry and production mapping customers who need to move large quantities of raw spatial information to an actionable or exploitable format.

# **NEW PLATFORMS**

### **GEOMEDIA 2018 AND CORE COMPONENTS**

The ImageStation suite of products has been updated for compatibility with GeoMedia 2018 and its underlying core components, including Common Raster Platform and Common Coordinate Systems.

# **LICENSING**

Starting with the Power Portfolio 2018 release, licenses are no longer based on Certificate-file based technology. Instead, licenses are based on Activation IDs, allowing you to activate products without providing Host IDs or other hardware-related parameters. You can also re-host without emailing the licensing team for assistance. The Power Portfolio 2018 release also includes improved tools that make it easier to install licenses, set up license servers, and provide more professional error handling. Finally, the Power Portfolio 2018 release includes improved customer notification in the products, such as an "end of subscription" message in the Start-up screen. These more secure and automated processes, along with a new licensing portal, provide you with a better overall user experience.



February 27, 2018



# **NEW TECHNOLOGY**

# **EXPANDED SUPPORT FOR SATELLITE SENSORS IN ISPM/ISAT**

The *Tools >> IKONOS/GeoEye* menu in ISPM has been renamed to *Tools >> Satellite* and the functionality has been greatly expanded. The *Reformat Images* command has been modified to include support for almost any sensor that provides rational functions in the form of RPCs. Many generic orbital pushbroom (GOP) models can also be ingested, as well as Replacement Sensor Model (RSM) data coming in the form of NITF files. The Satellite Triangulation module in ImageStation Automatic Triangulation (ISAT) has been updated to be able to perform bundle adjustments on these projects, even for those that have dissimilar polynomial coefficient denominator terms, which was a restriction in the past. This adjustment capability is included with ISAT, and the ImageStation Satellite Triangulation (ISST) module is not required. It supports the following sensors with RPC, RSM, and GOP metadata:

- RPC: ALOS PRISM JAXA CEOS (VOL-ALPSM\*)
- RPC: CARTOSAT (\*.tif) with external (decrypted) \*\_rpc.txt file
- RPC: DEIMOS-2, DMC-3 NRGB (or PAN) TIFF (\*.tif) with external RPC file (\*\_rpc.txt)
- RPC: Digital Globe (GeoEye-1, QuickBird-2, WorldView 1-4) (\*.TIL with \*.RPB)
- RPC: DPPDB (\*[LF|RF].ntf) with IMRFCA embedded tag
- RPC: DubaiSat-2 (D2\_\*.tif) with external \*\_rpc.txt file
- RPC: Gokturk-2 with external RPC.txt file1
- RPC: IKONOS/GeoEye (\*.ntf) or \*.tif, \*.jp2) with (\*\_rpc.txt). Also works for UrtheCast sensor data.
- RPC: KazEOSat-1.2 DIMAP (\*.dim)
- RPC: KOMPSAT-2, KOMPSAT-3 (MSC \*.tif, K3 \*.tif)
- RPC: PeruSat-1 DIMAP (DIM \*.XML) with external RPC \*.XML file
- RPC: Pleiades DIMAP v2 (DIM\_PHR\*.XML)
- RPC: RapidEye (\*\_metadata.xml) with external \*\_rpc.xml file
- RPC: SPOT 6,7 DIMAP (DIM \*.XML) with external RPC \*.XML file
- RPC: Standalone BGRN (or PAN) TIFF (\*.tif) with external RPC file (\*\_rpc.txt, \*.rpc). Also works for Deimos-1, SkySat, PlanetScope (Dove satellite), ZY-3, TH01, and TeLEOS sensor data.
- RPC: Standalone NITF (\*.ntf) with RPC00B embedded tag. Also works for OrbView sensor data.
- RSM: Standalone NITF (\*.ntf) with RSMPCA, RSMIDA embedded tags
- GOP: ALOS AVNIR-2 JAXA CEOS (VOL-ALAV2\*)





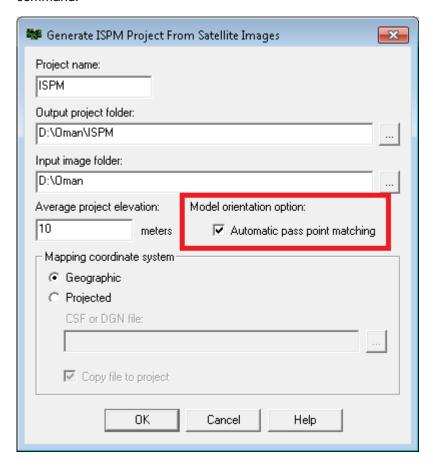
- GOP: ALOS PRISM JAXA CEOS (VOL-ALPSM\*)
- GOP: EROS (\*.1A.16bit.tif) and (\*.1A) with \*.pass and \*.tqr files
- GOP: FORMOSAT-1,2 DIMAP (\*.dim)
- GOP: Gokturk-1, GKT DIMAP (PM\_\*.XML)
- GOP: KazEOSat-1 DIMAP (\*.dim)
- GOP: OrbView (\*.tif) with \*.eph, \*.att, \*.pvl files
- GOP: Pleiades DIMAP v2 (DIM\_PHR\*.XML)
- GOP: SPOT5 DIMAP (\*.dim)
- GOP: SPOT6,7 DIMAP v2 (DIM\_\*.XML)
- GOP: THEOS-1 DIMAP (\*.dim)
- GOP: VNREDSat-1 DIMAP (\*.dim)





# **AUTOMATIC PASS/TIE POINT GENERATION FOR RPC PROJECTS**

An option has been added to the *Tools >> Satellite >> Generate ISPM Project* command in ISPM that will cause the command to automatically generate pass/tie points on satellite images that are ingested through this command.

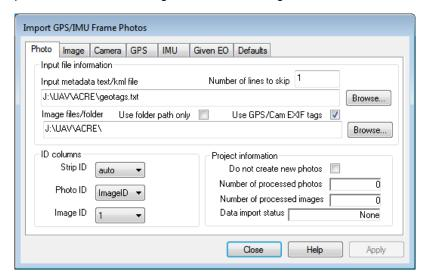






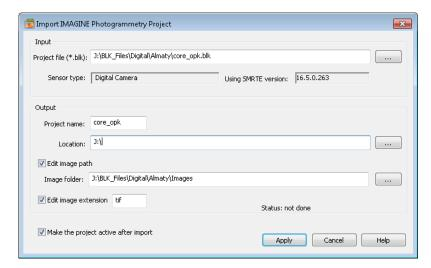
### **IMPORT UAV DATA**

A new module has been added to the ISPM (ImageStation Photogrammetric Manager) Tools menu that streamlines the import process for UAV data. It can automatically extract camera, photo, and exterior orientation parameters from EXIF tags stored in the image files.



# IMPORT IMAGINE PHOTOGRAMMETRY PROJECTS

A new module has been added to ISPM to import IMAGINE Photogrammetry project block files (\*.BLK) into ImageStation. Project parameters, photos and photo coordinates, camera, and control point data are included in the translation. The command works for projects that contain aerial frame photography and most satellite sensor projects, but will not import ADS, VisionMap, or CSM projects. All supported satellite sensor projects are converted to rational functions (RPCs) prior to importing into ImageStation.

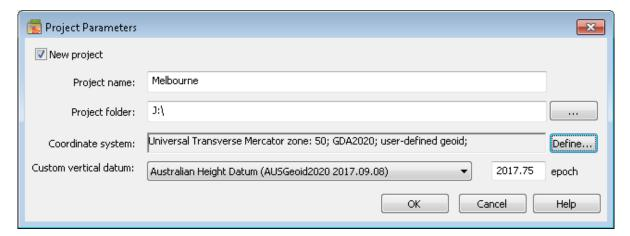






# ABILITY TO MAP ADS DATA TO GDA94 AND GDA2020 DATUMS

Users can now import ADS imagery that is referenced to the Australian GDA94 and GDA2020 datums into ISPM for use with the rest of the ImageStation products. These use the 7 parameter Bursa Wolf transformation that ties to the appropriate epoch which the user can key in (in decimal years) during the import process. Previously, this data could only be imported with reference to WGS84.

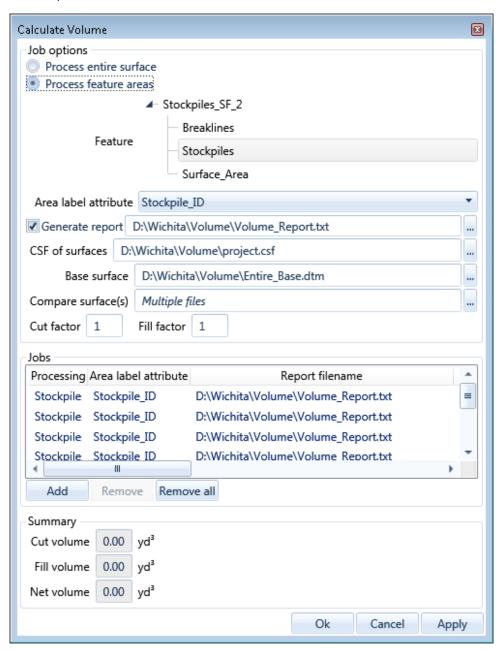






# **CALCULATE VOLUME**

A new command **Calculate Volume** has been added to ImageStation DTM for GeoMedia (ISDG) to calculate the cut and/or fill volumes between two surfaces (or between multiple pairs of surfaces) by projecting the triangles from the compare surface onto the base surface.



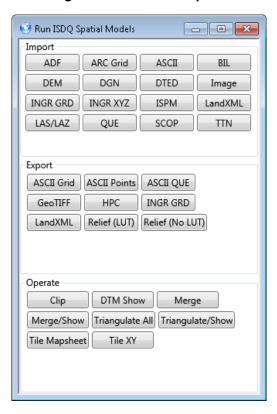




# ISDQ SPATIAL MODELS

In addition to the powerful **ISDQ** workflow editor interface, **ISDQ** provides a simplified command panel interface for running a number of predefined workflows. These predefined workflows are implemented as spatial models that call the underlying **ISDQ** command line utilities. The actual **ISDQ** spatial models are delivered to the *ISDQ* product folder under *\Program\Spatial\_Models* and can be viewed using a text editor or the **Spatial Modeler Editor** delivered with **GeoMedia** and **ERDAS IMAGINE**. Advanced users with a **GeoMedia Professional** or **ERDAS IMAGINE Professional** license can also create and edit spatial models.

To access ISDQSM, use your operating system's **Start** menu, navigate to **ImageStation DTMQue 2018**, and then click **ImageStation DTMQue Spatial Models**.



# SUPPORT FOR GEOTIFF ELEVATION FILES

Elevation Manager was updated to support 16-bit integer and 32-bit floating point GeoTIFF files as elevation files for use in ImageStation applications, including ImageStation DTMQue (ISDQ) and ImageStation OrthoPro (ISOP) for orthorectification.

# SUPPORT FOR VERSION 1.4 LAS/LAZ FILES

ImageStation surface libraries were modified to handle the latest version of LAS and LAZ format files in the industry. With a Hexagon Geospatial-written parser for the formats, reading the data is now much faster than when using third party libraries; the larger the file, the better the performance improvement.



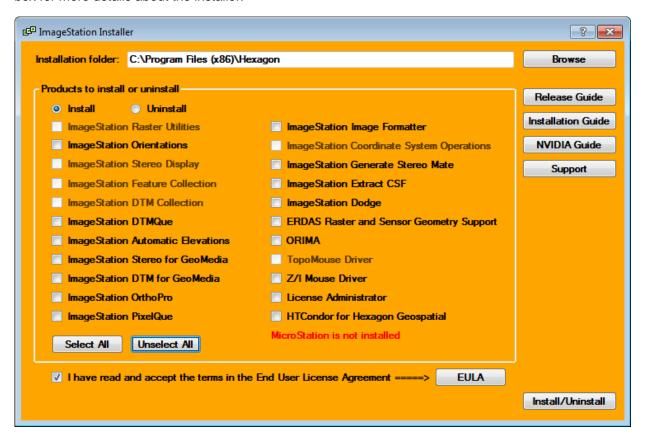


### LABEL CHANGE FOR CURSOR SENSITIVITY SETTINGS

In ImageStation Stereo for GeoMedia (ISSG), the labels for the cursor sensitivity, High/Low/Mens, have been changed to High/Med/Low on the Cursor Sensitivity, Coordinate Readout, and SSE dialogs.

### **NEW PRODUCT INSTALLER**

A new installer for the ImageStation products has been added to the root folder of the delivery media. ImageStationInstaller.exe lets users pick all the products they want to install or uninstall, and then installs or uninstalls them in passive (unattended) mode. Click the question mark icon in the upper right corner of the dialog box for more details about the installer.



# SUPPORT FOR NVIDIA QUADRO P SERIES GRAPHIC CARDS (ISPM, ISAT, ISSG, ISSD)

Support for NVIDIA Quadro P series graphic cards has been added to the ImageStation applications which can perform stereo display.





# SYSTEM REQUIREMENTS

# **IMAGESTATION**

64-bit: Intel 64 (EM64T), AMD 64, or equivalent (Multi-core processors are strongly recommended)			
4 GB minimum, 8 GB minimum for ImageStation Automatic Elevations-Extended			
4 GB for software  Data storage requirements vary by mapping project <sup>1</sup>			
<ul> <li>Windows® 7 SP1 or higher, Professional and Ultimate (64-bit)</li> <li>Windows® 10, Professional and Enterprise (64-bit)</li> </ul>			
<ul> <li>Any GeoMedia-supported warehouse connection - see GeoMedia documentation for details on read-only and read-write database server connections and versions that are supported</li> <li>SQL Server or SQL Server Express 2014, 2016, or 2017 (64-bit) is required for ImageStation DTM for GeoMedia</li> </ul>			
ImageStation is compatible with the following software packages and may require them, depending on the modules used.  ImageStation Photogrammetric Manager  ImageStation Image Formatter recommended  ERDAS Raster and Sensor Geometry required for expanded satellite support for Remote Sensor workflows  ImageStation Automatic Elevations  Compatible with MicroStation V8i which must be installed first if writing data to DGN format is required  ImageStation DTMQue  ERDAS Raster and Sensor Geometry required for using ImageStation DTMQue Spatial Models (ISDQSM)			





ImageStation Automatic Elevations-Extended

ImageStation Image Formatter

No prerequisites

ImageStation Automatic Triangulation

ImageStation Photogrammetric Manager is required

ImageStation Satellite Triangulation

- ImageStation Photogrammetric Manager is required
- ImageStation Automatic Triangulation is required

ImageStation Stereo Display

ImageStation Feature Collection

MicroStation V8i is required

ImageStation DTM Collection

- MicroStation V8i is required
- ImageStation Stereo Display and ImageStation Feature Collection are recommended

ImageStation OrthoPro

ImageStation PixelQue

ImageStation Stereo Viewer for GeoMedia

GeoMedia Essentials, Advantage, or Professional tier is required

ImageStation DTM for GeoMedia

- GeoMedia Essentials, Advantage, or Professional tier is required
- GeoMedia Advantage or Professional, and ImageStation Stereo for GeoMedia are recommended
- SQL Server or SQL Server Express 2014, 2016, or 2017 (64-bit) is required





	ImageStation Stereo for GeoMedia  GeoMedia Advantage or Professional tier is required	
Graphics Boards	See table "Currently Qualified Graphics Boards for Stereo Viewing"	
	The following HD monitors are currently qualified for stereo viewing (although others may adequately perform):	
	<ul> <li>Planar, model SA2311W 3D Vision™ Ready Monitor</li> </ul>	
	Acer model GD235	
	Samsung model 2233rz	
Graphics Displays	ViewSonic model VX2268wm	
, , ,	<ul> <li>ViewSonic model V3D245 (single display only)</li> </ul>	
	ASUS model VG278H (single display only)	
	ASUS model VG278HE	
	BenQ models XL2420T/Z	
	4K Ultra HD monitors are not currently supported.	
	3D pointing device (Z/I Mouse, softmouse 3D, Stealth 3D Mouse (E-Type and V-Type), TopoMouse) highly recommended for ISSD, ISSV, and ISSG	
	Software security (Hexagon Geospatial Licensing) requires one of the following:	
Peripherals	Internet connection for online license activation	
	Ethernet card for offline license activation	
	One USB port for hardware key for offline license activation	





# CURRENTLY QUALIFIED GRAPHICS BOARDS FOR STEREO VIEWING<sup>2,3</sup>

Graphics Board	NVIDIA 3D Active 1 display	NVIDIA 3D Active 2 displays (stereo/mono)	NVIDIA 3D Active 2 displays (stereo/stereo)
Quadro GP100 <sup>7</sup>	yes	yes	yes <sup>4</sup>
Quadro P6000 <sup>7</sup>	yes	yes	yes <sup>4</sup>
Quadro P5000 <sup>7</sup>	yes	yes	yYes⁴
Quadro P4000	yes <sup>4</sup>	yes <sup>4</sup>	yes <sup>5</sup>
Quadro P2000	yes <sup>4</sup>	yes <sup>4</sup>	yes <sup>5</sup>
Quadro M6000	yes	yes	yes
Quadro M5000	yes	yes	Yes⁴
Quadro M4000	yes <sup>4</sup>	yes <sup>4</sup>	yes <sup>5</sup>
Quadro K6000	yes	yes	yes
Quadro K5200	yes	yes	yes
Quadro K5000	yes	yes	yes
Quadro K4200	yes	yes	yes <sup>4</sup>
Quadro K4000	yes	yes	yes <sup>4</sup>
Quadro 6000 <sup>6</sup>	yes	yes	yes <sup>4</sup>
Quadro 5000 <sup>6</sup>	yes	yes	Yes⁴
Quadro 4000 <sup>6</sup>	yes	yes	yes <sup>4</sup>





Quadro FX 5800 <sup>6</sup>	yes	yes	yes
Quadro FX 4800 <sup>6</sup>	yes	yes	yes <sup>4</sup>
Quadro FX 4700 <sup>6</sup>	yes	yes	yes
Quadro FX 4600 <sup>6</sup>	yes	yes	yes

### SYSTEM REQUIREMENTS NOTES

Important - Be sure to get dual-link adaptors that are USB powered, such as the **BizLink XT625** or the **Accell B087B-002B** (or **B087B-007B**) models. All monitor cables must be **dual-link** DVI to support stereo display.

<sup>&</sup>lt;sup>1</sup> Disk I/O is usually the slowest task in geospatial data processing. Faster hard disks improve productivity. Reading data from one disk, writing temporary data to a second disk, and writing final data to a third disk improves performance. Disk arrays improve productivity, but some RAID options slow performance. Network disk drives are subject to network limitations.

<sup>&</sup>lt;sup>2</sup> Refer to the **NVIDIA Driver Configuration Instructions** on the ImageStation product DVD for driver information for each graphics card and operating system.

<sup>&</sup>lt;sup>3</sup> See the **Known Issues** section for more information about graphics drivers.

<sup>&</sup>lt;sup>4</sup> DP to DVI-D dual-link adaptor required.

<sup>&</sup>lt;sup>5</sup> Two DP to DVI-D dual-link adaptors required.

<sup>&</sup>lt;sup>6</sup> These cards are no longer tested. Information is for legacy purposes only.

<sup>&</sup>lt;sup>7</sup> These cards require 8-pin PCle power cables. Make sure your computer's power supply provides this type of power cable, or use a 6-pin to 8-pin PCle power adaptor cable.



# **ISSUES RESOLVED**

# **IMAGESTATION ORIENTATIONS (ISPM, ISAT, ISST)**

CR#	Summary - Orientations	Description/ How to Reproduce
1-LMH8EK	Image residuals missing for rotated GeoEye case	When running the bundle adjustment on the GeoEye data sets that have rotated images, the image residuals are not being reported. Object residuals are reported correctly, and the overall solution is fine – there are just no image stats.
1-KHEJXO	Ground coordinate readout for ADS projects problem in Multiphoto	Open any ADS project with Multiphoto Orientations. Right-click in the middle status bar area at the bottom of the main window and change the coordinate readout to Geound Coordinates. Move the cursor over any stereo view. The coordinate readout changes to coordinate overflow error characters.
1-T3SXP3	Project with more than 16 blocks causes PhotoTX not to open	The attached project has 38 blocks. If you open the project with PhotoTX, the OK button never enables, even if you click on the valid blocks. When you click Close, the program crashes. If you delete the blocks such that there are 16 or less (including the internal "_bundle_" blocks), then everything functions correctly.
1-R3VV7R	ISAT matching Autostretch option isn't working	If the user enables the Autostretch option in ISAT point matching, the stretching does not get applied. There are many errors written to the log file indicating that the was an "Error reading from histogram" once the matching gets to the full resolution matching level. However, the overall matching process does complete. Development has traced the problem to an improper memory allocation in CFL histo module. Problem does not occur in 14.00 release.
1-LMI5JP	Corrupted stereo view in roam	When a stereo view is loaded into roam in the Windows 10 environment, the bottom of the display becomes blurred. This happens because of changes made in the video drivers and the operating systems. Problem also affects ISSD and ISSG.
1-QPZN6V	Adding photos via Edit Photos command creates duplicate point measurements	Open a project that has photos in it with points measured on the photos, then go to the Edit Photos command, key in a new Photo ID and Image File name, and click Apply to create the photo. The photo gets created fine, but all the point measurements from the first photo in the list are duplicated in the new photo, which effectively corrupts the photo/project. User has to open the photo file with a text editor to remove the point measurements. Point measurements should NOT be copied when the edit results in a new photo being created.
IG-6336	Changes to IKONOS adjustment options are not honored	If the user runs the bundle adjustment for satellite projects, goes to Options >> IKONOS Options, makes some changes and clicks OK, and runs the bundle adjustment, new settings are honored. But if the user re-visits the dialog and makes changes, they are NOT honored. User must switch out of the project and re-open it to get it to honor the new adjustment settings.





IG-6804	Import ADS Fails for certain images	Received a data set from a customer with images that were longer than any we've seen before. Two of the 50 images in the
		project would fail to import.

# **IMAGESTATION STEREO DISPLAY (ISSD)**

CR#	Summary - ISSD	Description / How to Reproduce
IG-9681	Windows 10 upgrade causes ISSD to fail to start	The Windows 10 Fall Creators Edition has a bug which causes products with App Paths registry entries longer than 250 characters to get completely ignored, causing ISSD, ISFC and ISDC to fail to start. Starting ISSD results in the following error:  "OS cannot load C:\Program Files(x86)\Hexagon\ImageStation Stereo Display 2016\bin\issddlm.dll. Error126  MDL loader:cannot load library(DLL or MDL common library)issddlm"  WORKAROUND: Add the following to the system PATH environment variable:  C:\Program Files (x86)\Common Files\Intergraph  C:\Program Files (x86)\Common Files\ZI Imaging  C:\Program Files (x86)\Hexagon\ImageStation Stereo Display 2016\bin C:\Program Files (x86)\Hexagon\ImageStation Stereo Display 2016\bin C:\Program Files (x86)\Hexagon\ImageStation Stereo Display 2016\mathred{bin}
1-LMI560	Corrupted stereo view in roam	When a stereo view is loaded into roam in the Windows 10 environment, the bottom of the display becomes blurred. This happens because of changes made in the video drivers and the operating systems. Problem also affects Orientations and ISSG.

# **IMAGESTATION STEREO FOR GEOMEDIA (ISSG)**

CR #	Summary - ISSG	Description / How to Reproduce
IG-2324	Remove multiple refreshes when loading stereo display	When enabling the stereo view with the model space fitted to the Map Window, ISSG repaints the vectors over and over, sometimes as much as 5 times. This is time consuming.
1-VSDFW1	Installing ISSG after GI Toolkit causes CPD dialog to not display	Installing ISSG after GI Toolkit causes the CPD dialog to not display when you run GI Toolkit tab > Review panel > Properties Toggle command. Install GITK after ISSG, and the CPD dialog displays fine.
1-LMI5KH	Corrupted stereo view in roam	When a stereo view is loaded into roam in the Windows 10 environment, the bottom of the display is blurred. This happens





because of changes made in the video drivers and the operating systems. Problem also affects ISSD and Orientations.

# **IMAGESTATION DTM FOR GEOMEDIA (ISDG)**

CR#	Summary - ISDG	Description / How to Reproduce
1-TPOUAN	ISDG dialogs can get stuck in background	If the user switches focus to other applications while an ISDG dialog box is open, it is possible that the user won't be able to gain access back to the ISDG dialog box. To reproduce:  1. Open any ISDG dialog box, such as Calculate Volume. 2. Press ALT+TAB on the keyboard to switch to some other application such as Windows Explorer or task Manager. 3. Use ALT+TAB again to try to return to the Calculate Volume dialog box. 4. It disappears behind the GeoMedia main window, and you can't access it.  Note: There is one way to get it back; Hover your system cursor over the GM icon on the Windows Taskbar until the GM main window and Calculate Volume thumbnail images appear, right-click on the Calculate Volume thumbnail, and select "Move." This will force the dialog to the top and puts the system cursor on it so you can click to move it anywhere. It will stay in front after that.
IG-2771, IG-4411	Surface generation adds point to exterior boundary that gets used in triangulation	ISDG/ISDTM sometimes adds points at the point of intersection where obscure areas and/or breaklines get clipped at the model's edge. This causes gross errors along the surface edge. Model 13~37+13~38 from the Wichita project has 2 instances of this problem. Model 12~39+12~40 also has this problem.

# **IMAGESTATION IMAGE FORMATTER (ISIF)**

CR#	Summary - ISIF	Description / How to Reproduce
IG-5630	Crash while adding Gaussian overviews	Trying to use ISIF to reformat any file and add Gaussian overviews on Windows 10 causes a crash in RSetGen.dll. Problem does not occur on Windows 7, does not occur with 2015 release, and does not occur if averaged overviews are added instead.





# **IMAGESTATION AUTOMATIC ELEVATIONS EXTENDED (ISAE-X)**

CR#	Summary – ISAE-X	Description / How to Reproduce
IG-2557	XProSGM module crashes with certain data sets	Certain data sets could cause the XProSGM module to crash.
1-LKN28Z	Documented command line argument is insufficient	The documentation for the Thinning command line argument was insufficient. It lacked the list of legitimate values that can be entered to affect the thinning process of the point cloud.

# **IMAGESTATION ORTHOPRO (ISOP)**

IMAGEOTATION ORTHOTICO (1001)			
CR#	Summary – ISOP	Description / How to Reproduce	
1-MEHE4J	True Ortho process hangs if progress bar is disabled	If the user changes OrthoPro preferences to disable the display of progress bars, then VZGen.exe will hang shortly after starting the True Ortho process.	
1-M9RR97	ISOP is miscalculating surface footprints	The area surface areas are not being calculated correctly if the surface is rotated to a non-cardinal orientation. This is causing rectified areas to be clipped off at the corners.	





### DEPRECATED

### WINDOWS 8

Support for Windows 8/8.1 has been deprecated. Users should upgrade to Windows 10. Windows 7 is still supported.

### **SQL SERVER 2012**

Support for SQL Server 2012 with ISDG has been deprecated. Users should upgrade to SQL Server 2014 on Windows 7, or use SQL Server 2016 or 2017 on Windows 10.

### ISPM COMMANDS

The following commands are no longer supported and have been removed from ISPM:

- Import >> PEX/PHOREX
- Export >> P-CAP/PHOREX
- Export >> IMA
- Tools >> STARIMAGER
- Tools >> RSM Users should now use the Tools >> Satellite commands to ingest RSM data
- Tools >> IKONOS/GeoEve has been renamed to Tools >> Satellite

# **KNOWN ISSUES**

# JERKY ROAM PERFORMANCE IN ISSG ON WINDOWS 7

The use of NVIDIA *P, M*, and *K* series cards with ISSG on Windows 7 causes the roam view to momentarily halt when the stereo cursor passes over existing features that are locatable, which in turn causes a snap glyph to appear. This can result in extremely jerky roam if there are a lot of features displayed and **SmartSnap** options are enabled on the **Vector** tab. This problem does not occur with older cards, nor does it occur on Windows 10. Users can disable the **SmartSnap** options to alleviate the problem. We are continuing to investigate this with NVIDIA. Check with Hexagon Geospatial support for the latest information on this.

# **ABOUT US**

Hexagon Geospatial helps you make sense of the dynamically changing world. We enable you to envision, experience, and communicate geographic information. Our technology provides you the form to design, develop, and deliver solutions that solve complex, real-world challenges. Ultimately, this is realized through our creative software products and platforms.

CUSTOMERS. Globally, a wide variety of organizations rely on our products daily including local, state, and national mapping agencies, transportation departments, defense organizations, engineering and utility companies,





and businesses serving agriculture and natural resource needs. Our portfolio enables these organizations to holistically understand change and make clear, reliable decisions.

TECHNOLOGY. Our priority is to deliver products, platforms and solutions that make our customers successful. Hexagon Geospatial is focused on developing technology that displays and interprets information in a personalized, meaningful way. We enable you to transform location-based content into dynamic and useable business information that creatively conveys the answers you need.

PARTNERS. As an organization, we are partner-focused, working alongside our channel to ensure we succeed together. We provide the right platforms, products, and support to our business partners so that they may successfully deliver sophisticated solutions for their customers. We recognize that we greatly extend our reach and influence by cultivating partner relationships both inside and outside of Hexagon.

TEAM. As an employer, we recognize that the success of our business is the result of our highly motivated and collaborative staff. At Hexagon Geospatial, we celebrate a diverse set of people and talents, and we respect people for who they are and the wealth of knowledge they bring to the table. We retain talent by fostering individual development and ensuring frequent opportunities to learn and grow.

HEXAGON. Hexagon's solutions integrate sensors, software, domain knowledge and customer workflows into intelligent information ecosystems that deliver actionable information. They are used in a broad range of vital industries.

Hexagon (Nasdaq Stockholm: HEXA B) has more than 18,000 employees in 50 countries and net sales of approximately 3.3bn USD. Learn more at hexagon.com and follow us @HexagonAB.

# COPYRIGHT

© 2018 Hexagon AB and/or its affiliates. All Rights Reserved. Hexagon has registered trademarks in many countries throughout the world. Visit the <u>Trademarks Page</u> for information about the countries in which the trademarks are registered.

Product Documentation Terms of Use

PLEASE READ THESE TERMS CAREFULLY BEFORE USING HEXAGON GEOSPATIAL'S DOCUMENTATION ("DOCUMENT"). USE OF THIS DOCUMENT INDICATES ACCEPTANCE OF THIS AGREEMENT WITHOUT MODIFICATION. IF YOU DO NOT AGREE TO THE TERMS HEREOF ("TERMS"), DO NOT USE THIS DOCUMENT.

Use Of This Document

All materials in this Document are copyrighted and any unauthorized use may violate worldwide copyright, trademark, and other laws. Subject to the terms of this Agreement, Hexagon Geospatial (a Division of Intergraph Corporation) and Intergraph's subsidiaries ("Intergraph") hereby authorize you to reproduce this Document solely for your personal, non-commercial use. In consideration of this authorization, you agree to retain all copyright and other proprietary notices contained therein. You may not modify the Materials in any way or reproduce or publicly display, perform, or distribute or otherwise use them for any public or commercial purpose, except as specifically authorized in a separate agreement with Hexagon Geospatial.





The foregoing authorization specifically excludes content or material bearing a copyright notice or attribution of rights of a third party. Except as expressly provided above, nothing contained herein shall be construed as conferring by implication, estoppel or otherwise any license or right under any copyright, patent or trademark of Hexagon Geospatial or Intergraph or any third party.

If you breach any of these Terms, your authorization to use this Document automatically terminates. Upon termination, you will immediately destroy any downloaded or printed Materials in your possession or control.

#### Disclaimers

ALL MATERIALS SUPPLIED HEREUNDER ARE PROVIDED "AS IS", WITHOUT WARRANTY OF ANY KIND, EITHER EXPRESSED OR IMPLIED, INCLUDING, BUT NOT LIMITED TO, ANY IMPLIED WARRANTIES OF MERCHANTABILITY, FITNESS FOR A PARTICULAR PURPOSE, OR NON-INFRINGEMENT. Hexagon Geospatial does not warrant that the content of this Document will be error-free, that defects will be corrected, or that any Hexagon Geospatial Website or the services that make Materials available are free of viruses or other harmful components.

Hexagon Geospatial does not warrant the accuracy and completeness of this Document. Hexagon Geospatial may make changes to this Document at any time without notice.

#### Limitation Of Liability

IN NO EVENT SHALL HEXAGON GEOSPATIAL BE LIABLE FOR ANY DIRECT, INDIRECT, INCIDENTAL, SPECIAL OR CONSEQUENTIAL DAMAGES, OR DAMAGES FOR LOSS OF PROFITS, REVENUE, DATA OR USE, INCURRED BY YOU OR ANY THIRD PARTY, WHETHER IN AN ACTION IN CONTRACT OR TORT, ARISING FROM YOUR ACCESS TO, OR USE OF, THIS DOCUMENT.

#### Indemnification

You agree to defend, indemnify, and hold harmless Hexagon Geospatial, its officers, directors, employees, and agents from and against any and all claims, liabilities, damages, losses or expense, including reasonable attorneys fees and costs, arising out of or in any way connected with your access to or use of this Document.

#### Use Of Software

Use of software described in this Document is subject to the terms of the end user license agreement that accompanies the software, if any. You may not download or install any software that is accompanied by or includes an end user license agreement unless you have read and accepted the terms of such license agreement. Any such software is the copyrighted work of Hexagon Geospatial, Intergraph or its licensors.

### Links To Third Party Websites

This Document may provide links to third party websites for your convenience and information. Third party websites will be governed by their own terms and conditions. Hexagon Geospatial does not endorse companies or products to which it links.

Third party websites are owned and operated by independent parties over which Hexagon Geospatial has no control. Hexagon Geospatial shall not have any liability resulting from your use of the third party website. Any link you make to or from the third party website will be at your own risk and any information you share with the third party website will be subject to the terms of the third party website, including those relating to confidentiality, data privacy, and security.

#### Trademarks

The trademarks, logos and service marks ("Marks") displayed in this Document are the property of Hexagon Geospatial, Intergraph or other third parties. Users are not permitted to use Marks without the prior written consent of Hexagon Geospatial, Intergraph or the third party that owns the Mark. "Intergraph" is a registered trademark of Intergraph Corporation in the United States and in other countries. Other brands and product names are trademarks of their respective owners.

Find additional trademark information.

Procedure For Making Claims Of Copyright Infringement

Notifications of claimed copyright infringement should be sent to Hexagon Geospatial by mail at the following address: Intergraph Corporation, Attn: Intergraph Legal Department, P.O. Box 240000, Huntsville, Alabama 35824.

US Government Restricted Right





Materials are provided with "RESTRICTED RIGHTS." Use, duplication, or disclosure of Materials by the U.S. Government is subject to restrictions as set forth in FAR 52.227-14 and DFARS 252.227-7013 et seq. or successor provisions thereto. Use of Materials by the Government constitutes acknowledgement of Hexagon Geospatial or Intergraph's proprietary rights therein.

#### International Use

You may not use or export Materials in violation of U.S. export laws and regulations. Hexagon Geospatial makes no representation that Materials are appropriate or available for use in every country, and access to them from territories where their content is illegal is prohibited.

Hexagon Geospatial provides access to Hexagon Geospatial international data and, therefore, may contain references or cross references to Hexagon Geospatial products, programs and services that are not announced in your country. These references do not imply that Hexagon Geospatial intends to announce such products, programs or services in your country.

The Materials are subject to U.S. export control and economic sanctions laws and regulations and you agree to comply strictly with all such laws and regulations. In addition, you represent and warrant that you are not a national of, or otherwise located within, a country subject to U.S. economic sanctions (including without limitation Iran, Syria, Sudan, Cuba, and North Korea) and that you are not otherwise prohibited from receiving or accessing the Materials under U.S. export control and economic sanctions laws and regulations. Hexagon Geospatial makes no representation that the Materials are appropriate or available for use in every country, and access to them from territories where their content is illegal is prohibited. All rights to use the Materials are granted on condition that such rights are forfeited if you fail to comply with the terms of this agreement.

#### Revisions

Hexagon Geospatial reserves the right to revise these Terms at any time. You are responsible for regularly reviewing these Terms. Your continued use of this Document after the effective date of such changes constitutes your acceptance of and agreement to such changes.

#### Applicable Law

This Document is created and controlled by Hexagon Geospatial in the State of Alabama. As such, the laws of the State of Alabama will govern these Terms, without giving effect to any principles of conflicts of law. You hereby irrevocably and unconditionally consent to submit to the exclusive jurisdiction of the United States District Court for the Northern District of Alabama, Northeastern Division, or the Circuit Court for Madison County, Alabama for any litigation arising out of or relating to use of this Document (and agree not to commence any litigation relating thereto except in such courts), waive any objection to the laying of venue of any such litigation in such Courts and agree not to plead or claim in any such Courts that such litigation brought therein has been brought in an inconvenient forum. Some jurisdictions do not allow the exclusions or limitations set forth in these Terms. Such exclusions or limitations shall apply in all jurisdictions to the maximum extent allowed by applicable law

#### Questions

Contact us with any questions regarding these Terms.

